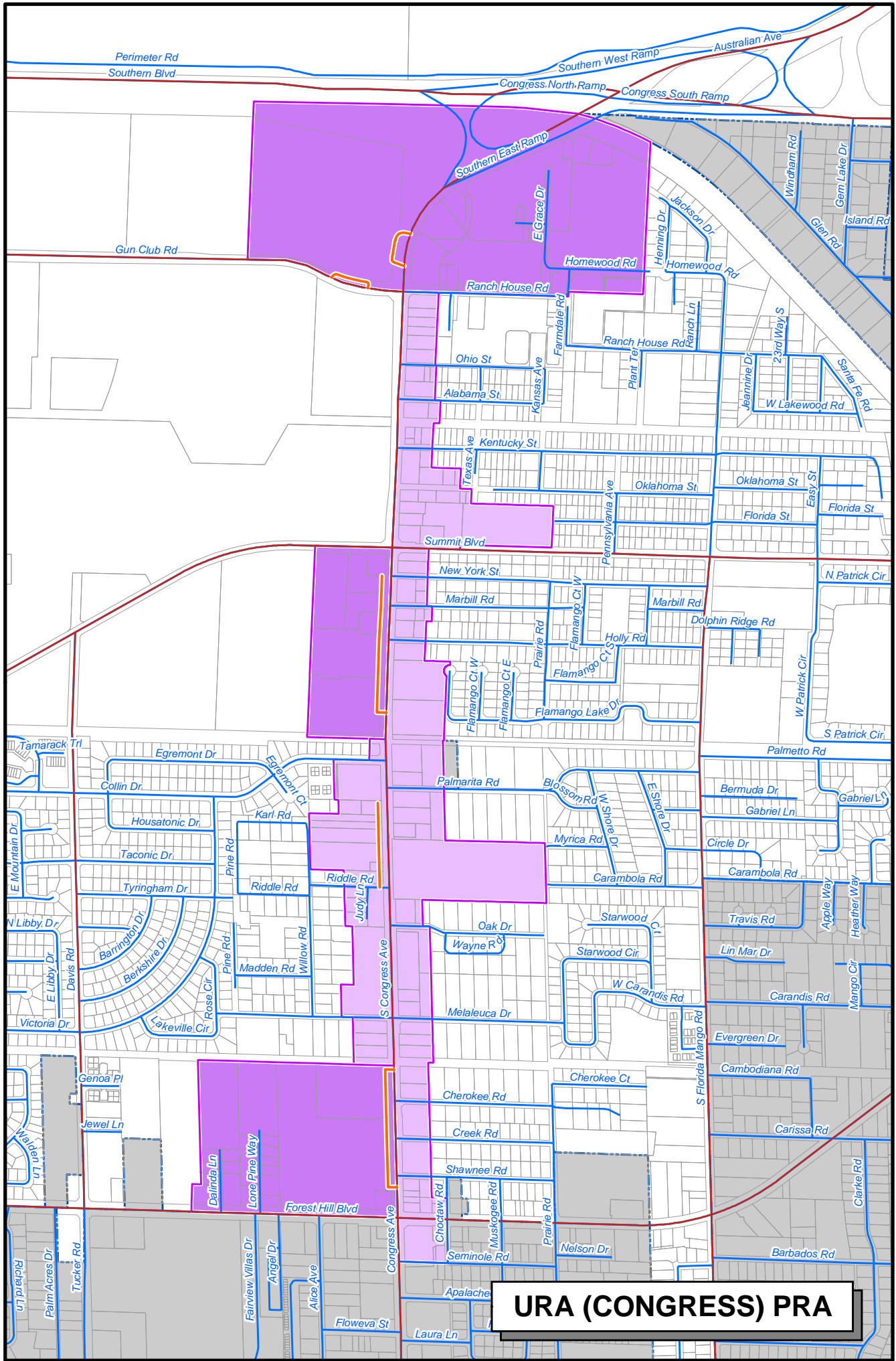









URA (MILITARY) PRA



URA (CONGRESS) PRA

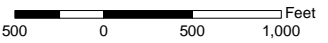
**MAP LU 9.1
URBAN REDEVELOPMENT
AREA REGULATING PLAN**

-  **URBAN INFILL**
(Predominately Residential With Encouraged Ground Floor Non-Residential Uses; 2 - 4 Story Buildings)
-  **URBAN CENTER**
(Balance Of Uses Including Residential, Retail, & Office Uses; 2 - 6 Story Buildings)
-  Interstate 95
-  Florida's Turnpike
-  Frontage Roads
-  Major Roads
-  Minor Roads

SOURCES: PBC Planning Division
Last Amended In Round 08-1 by Ord. 2008-033



**PALM BEACH COUNTY
COMPREHENSIVE PLAN
MAP SERIES**



Effective Date: 11/07/2008
Filename: N:\Map Series\WXDs\Adopted
Contact: PBC Planning Dept.